

#### **Topics**

Derby Dam Fish Screen


Water Year 2020 Outlook

NRCS Forecasted Data

Current/Projected Reservoir Operations



Derby Dam Fish Screen





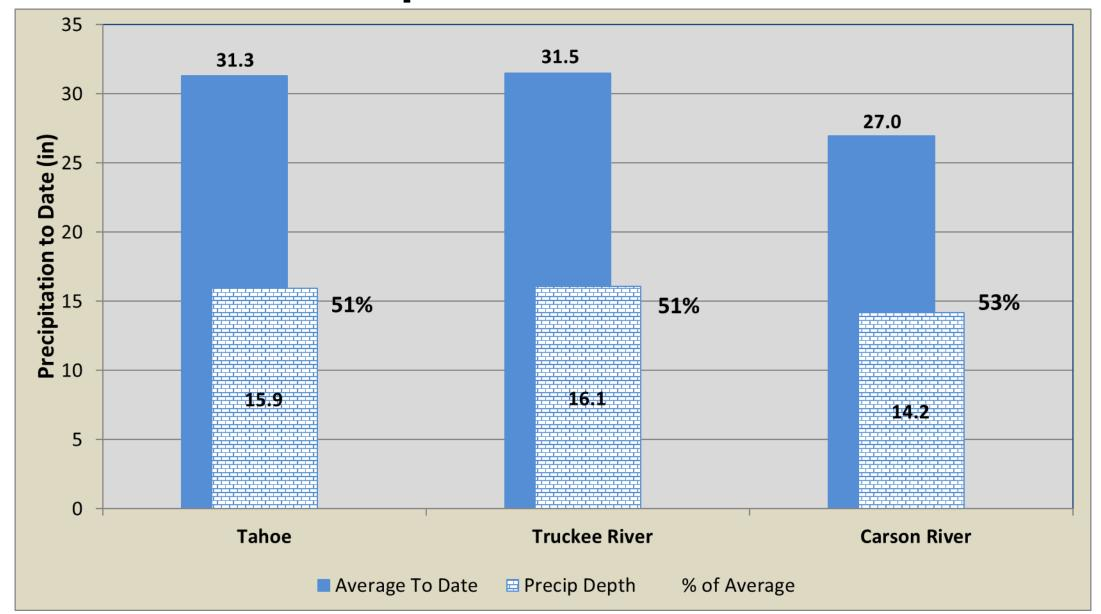






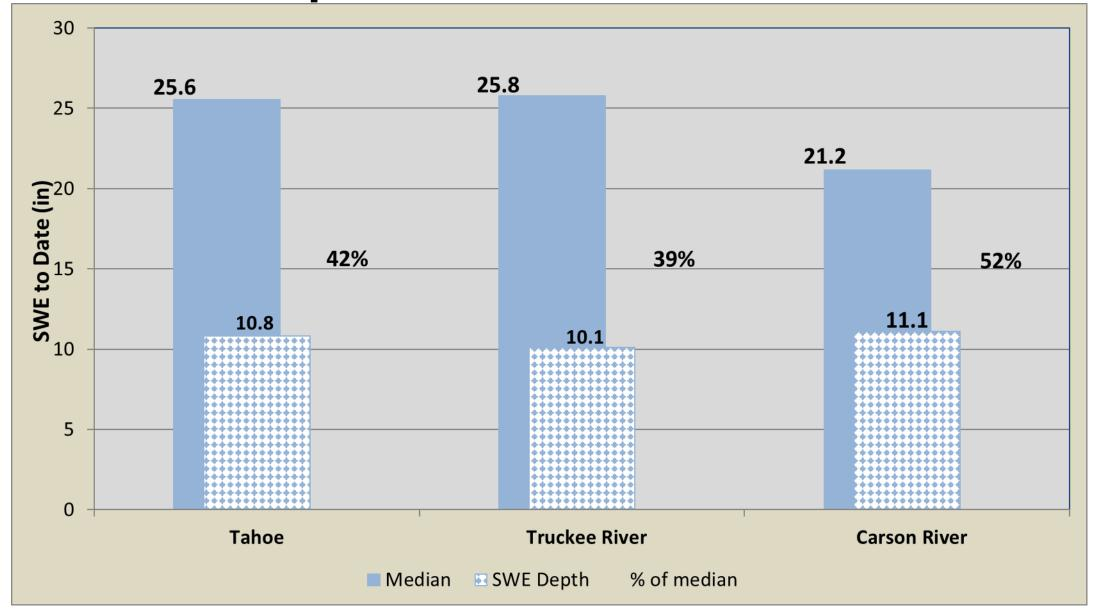


#### **Current WY Precipitation To Date**





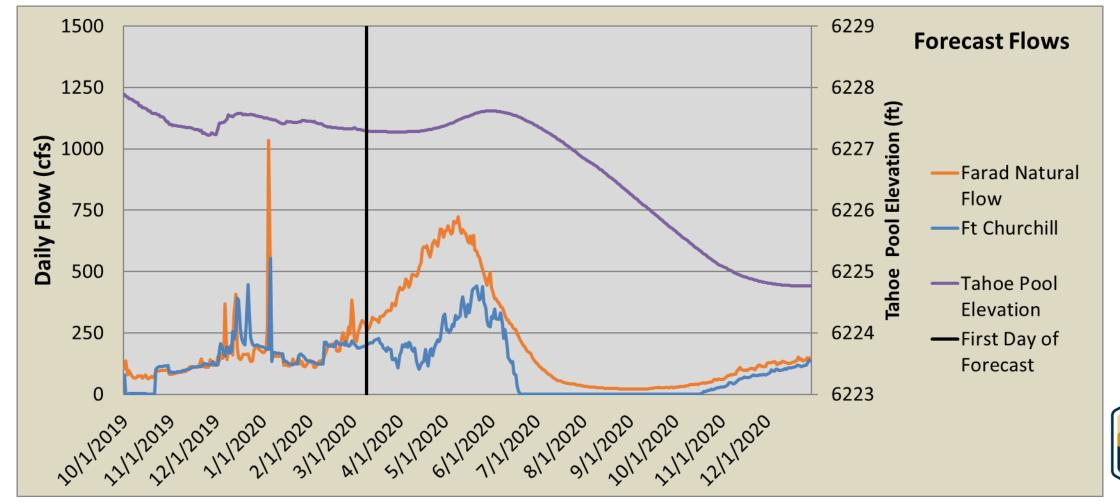
#### **Current Snowpack**





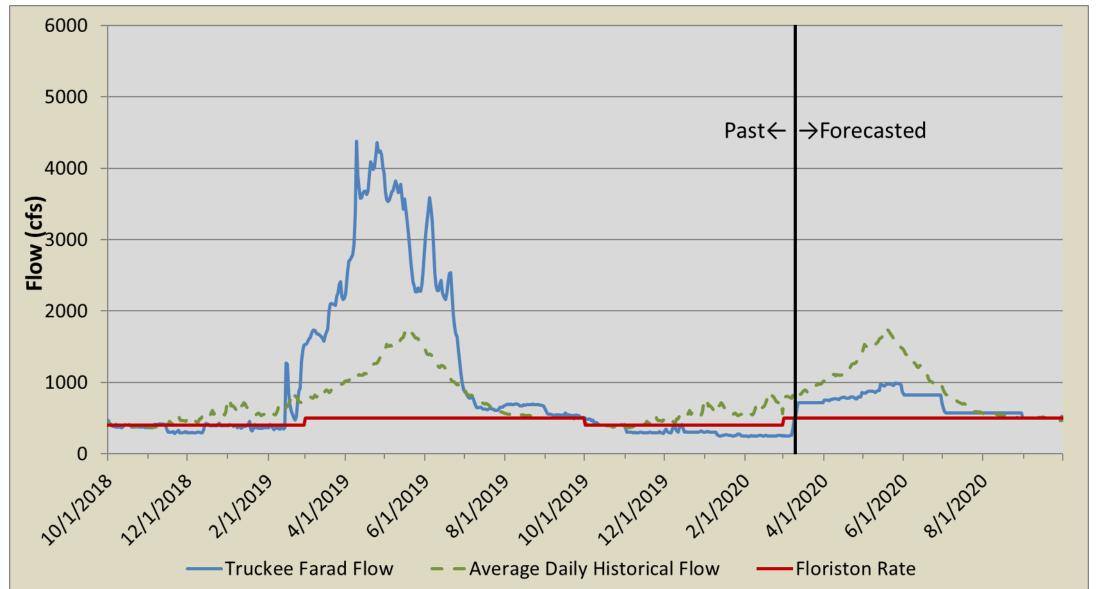
# WY 2020 Mar 1 NRCS Forecast -Hydrograph

	Farad AJ Vol (KAF)	Carson AJ Vol (KAF)	Tahoe Gate Closed Rise (ft.)
30% (W)	130	70	0.65
50% (M)	90	40	0.45
70% (D)	60	25	0.39



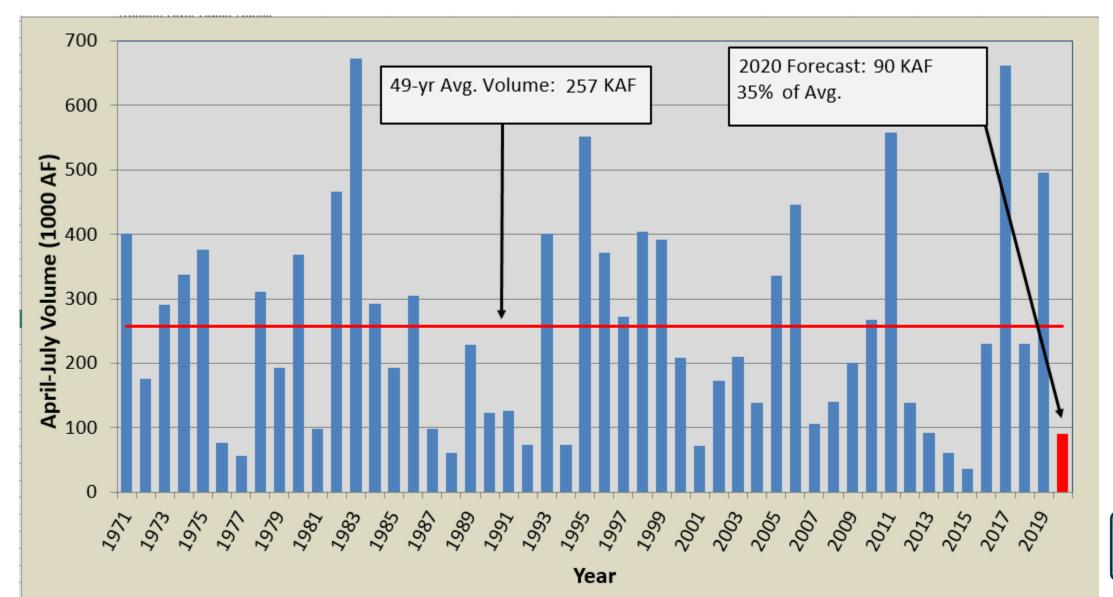


#### Average, Historic & Forecasted Farad Flow



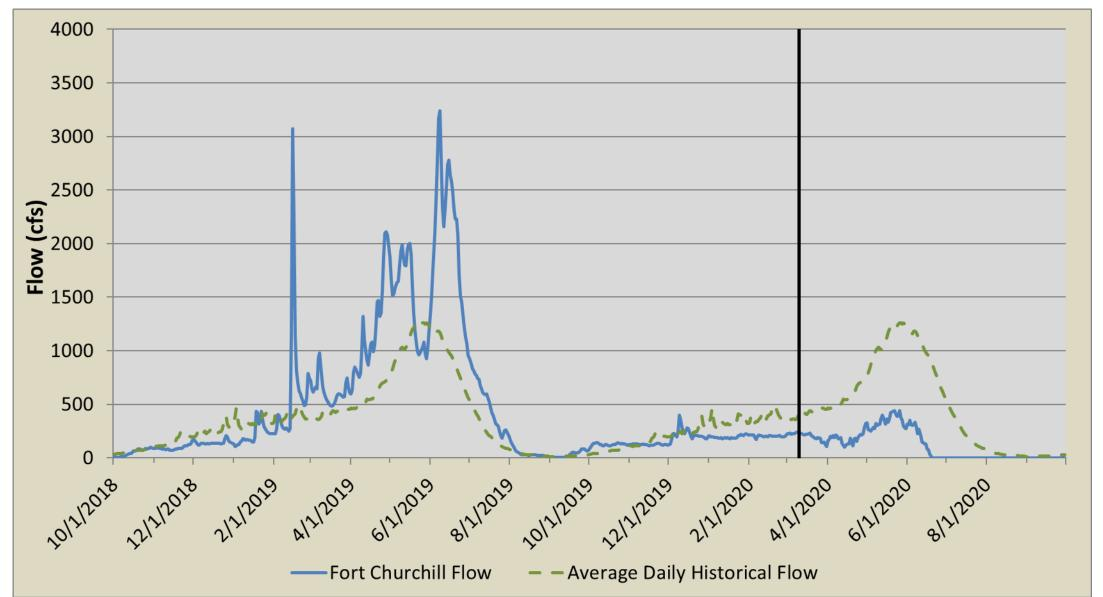


#### Historical & Forecasted A-J Runoff – Farad



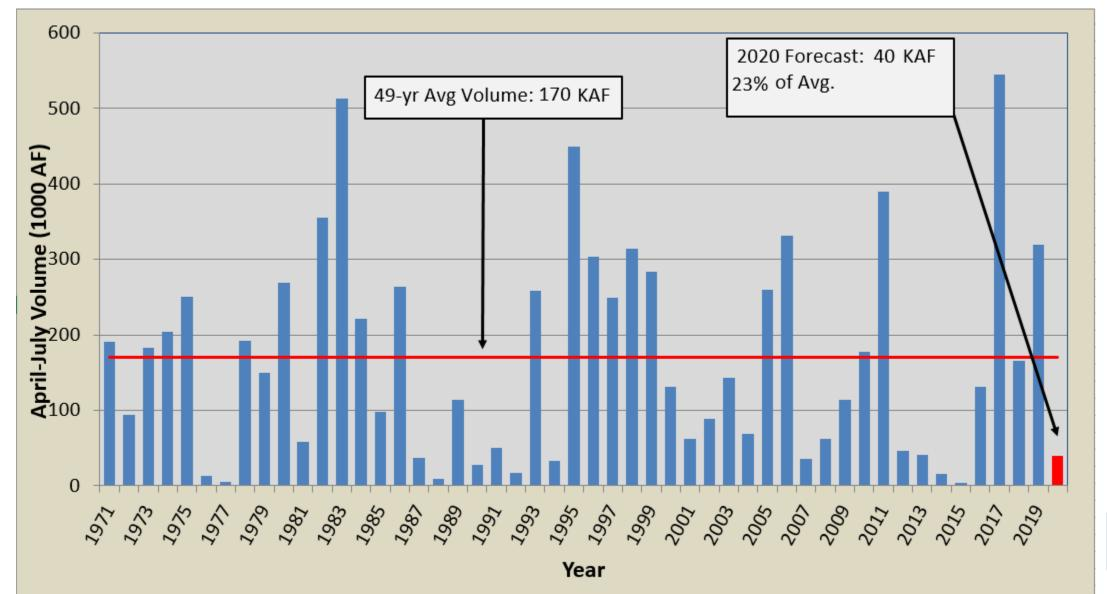


#### Average & Forecasted Ft. Churchill Flow



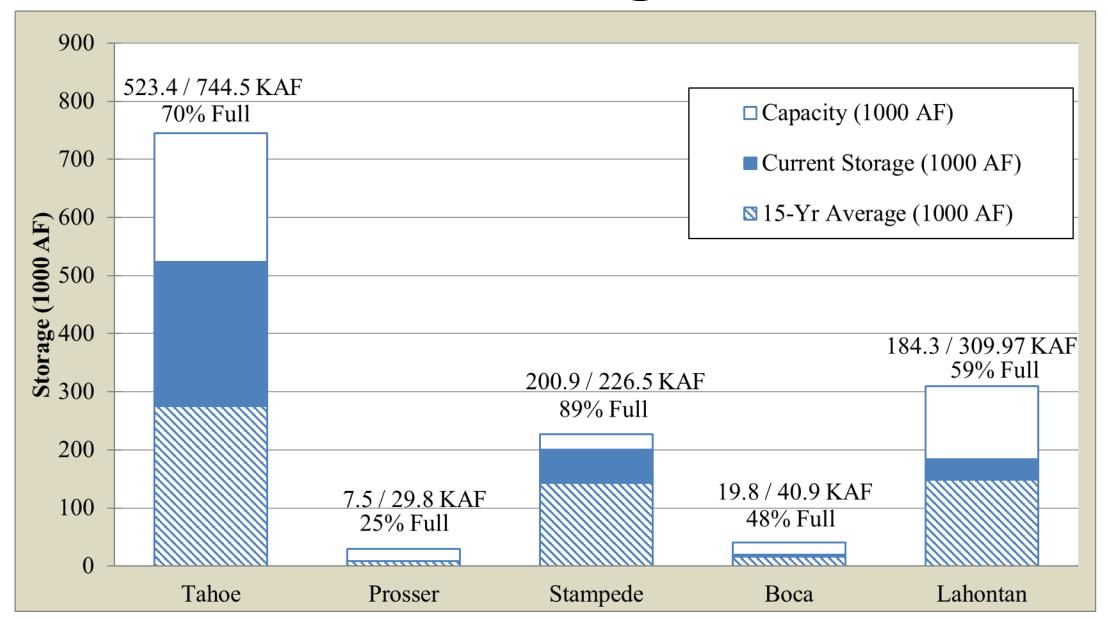


#### Historical & Forecasted A-J Runoff-Ft Churchill



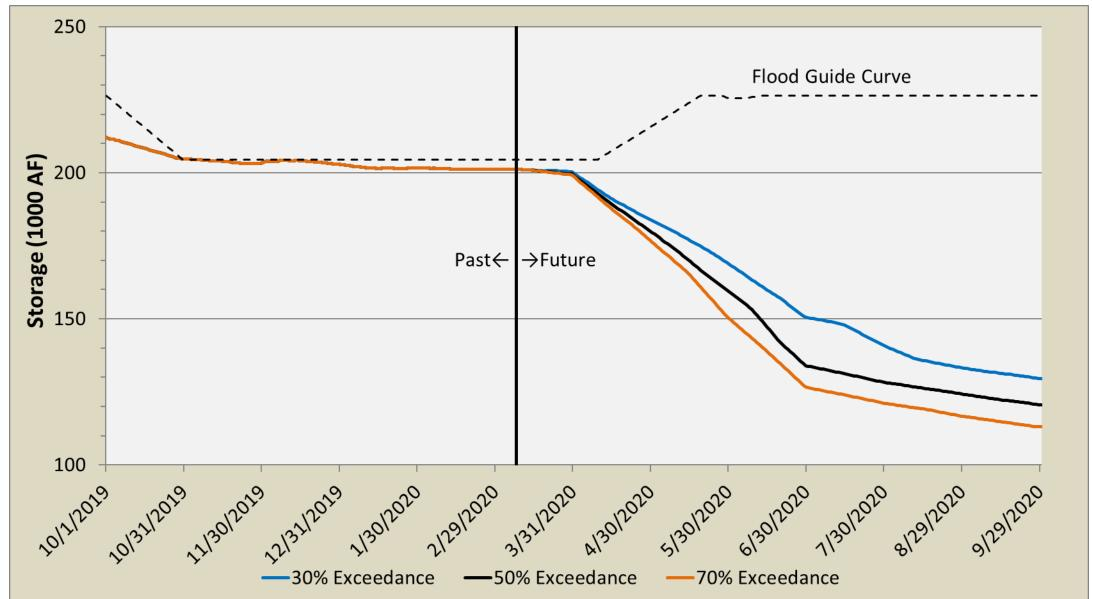


#### **Current Reservoir Storage**



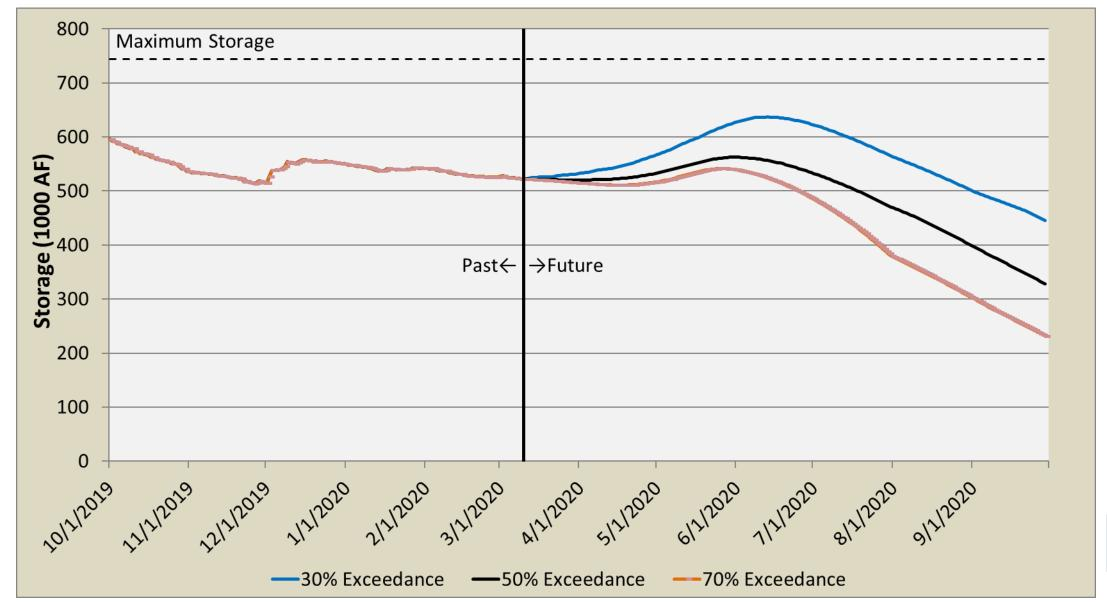


## Stampede Reservoir Storage Forecast





## Lake Tahoe Storage Forecast





# Forecasted Lahontan Inflows

Ft. Churchill Inflows = 220 cfs Lahontan Reservoir = 185,000 AF

#### CARSON RIVER - FORT CHURCHILL (FTCN2)

Mar 07

7am

PST

PDT

PDT

PDT

PDT

7am

PST

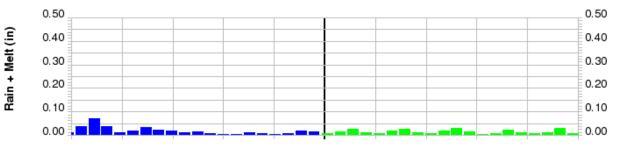
PST

Latitude: 39.29° N Longitude: 119.31° W

Location: Lyon County in Nevada River Group: Eastern Sierra

Issuance Time: Mar 10 2020 at 8:51 AM PDT Next Issuance: Mar 10 2020 at 3:00 PM PDT





Elevation: 4220 Feet

Mar 12

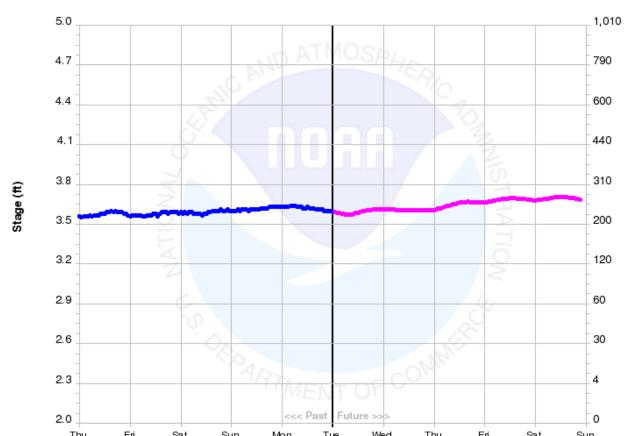
PDT

Mar 13

PDT

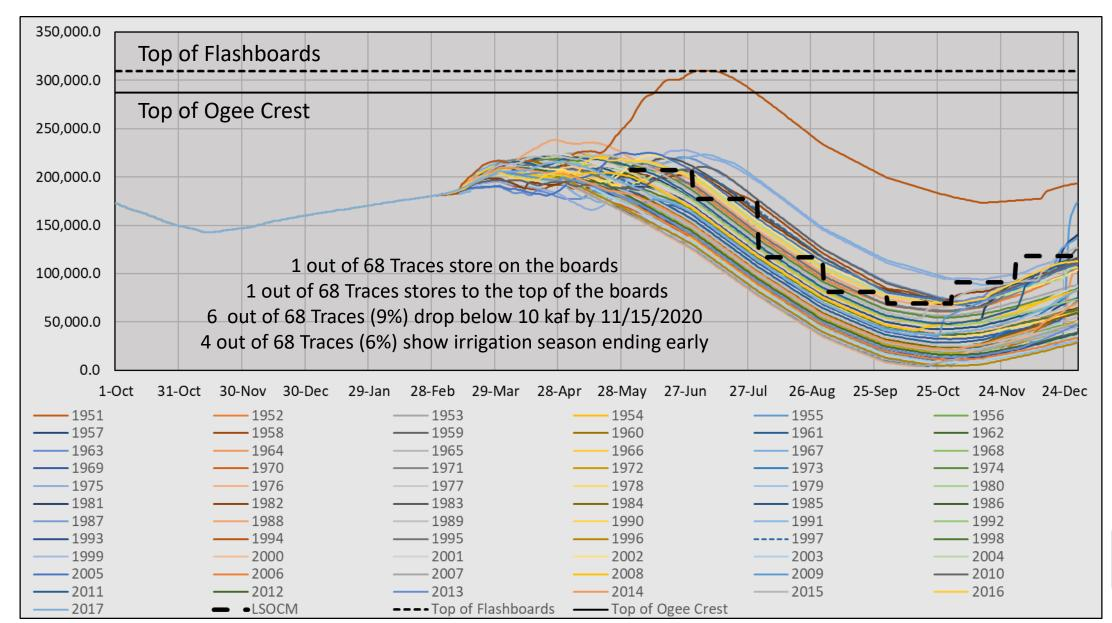
PDT

PDT





#### Lahontan Reservoir Storage Forecast





#### **Current Lahontan Operations**

- Diversions from the Truckee River to Lahontan are expected all year
- Lahontan only fills in 1 of 68 RFC traces
- Water supply is less than demand in 6% of the RFC traces





